

NEXT RENEWABLE FUELS INC. Columbia County, Oregon

Vicinity Map

LEGEND

Site Boundary

Tax Lots

→ Rail

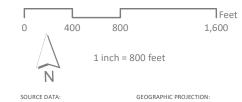
PGE Electrical Transmission Corridor

□ Driveway

Maintenance Road

Gas Line

Pipe Rack



Columbia County GIS Date

GEOGRAPHIC PROJECTION: NAD 83 HARN, Oregon North Lambert Conformal Conic

Date: 2/26/20 File: Port Westward Vicinity Ma

2023 Map Created By: BJV Map3 Project No: 2200315.0

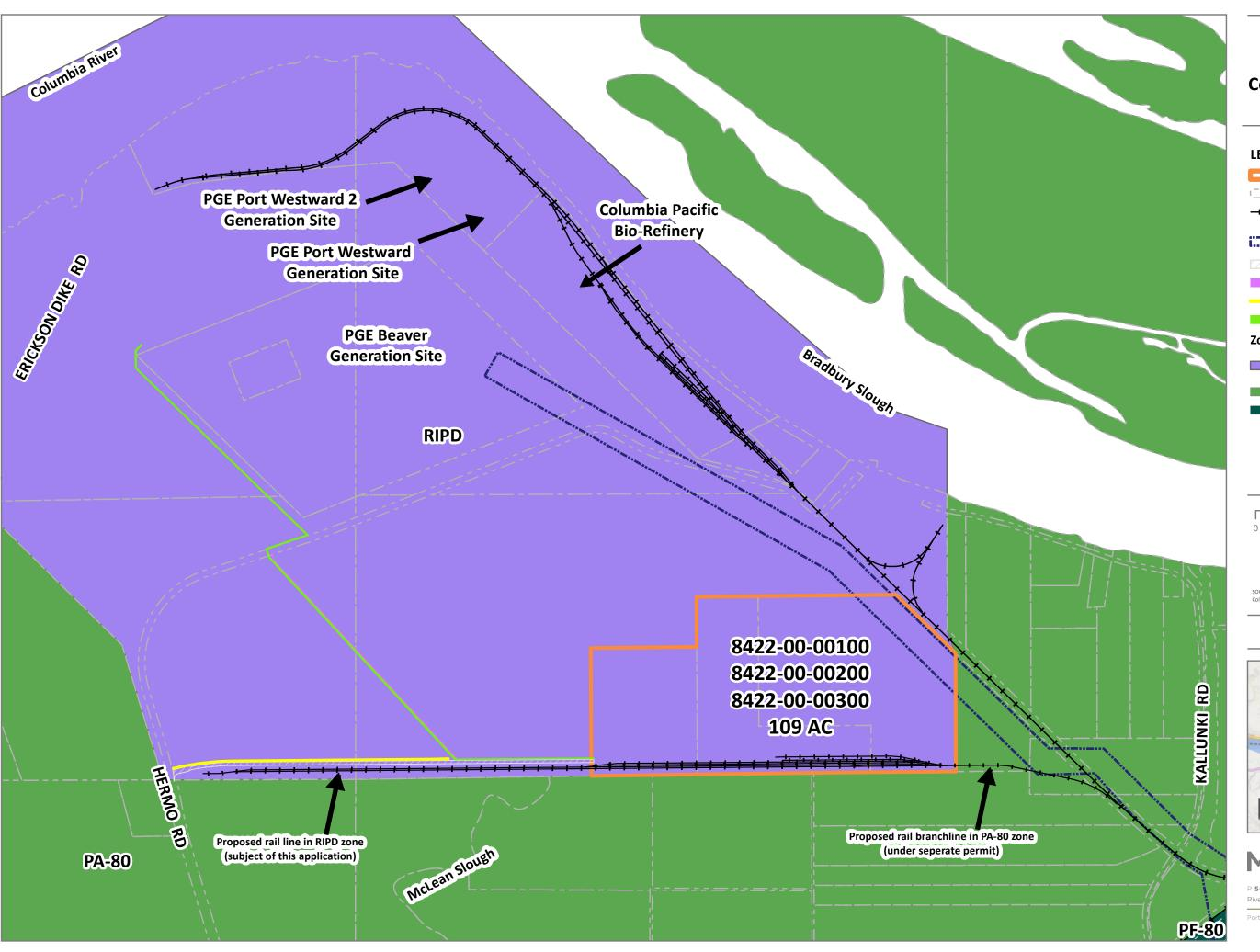


MACKENZIE

P **503.224.9560** • F **503.228.1285** • W **MCKNZE.COM** RiverEast Center, 1515 SE Water Avenue, #100, Portland, OR 97214

Portland, Oregon • Vancouver, Washington • Seattle, Washington

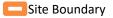
© 2014 MACKENZIE ALL RIGHTS RESERVED



NEXT RENEWABLE FUELS INC.

Columbia County, Oregon Zoning Map





□ Tax Lots

--- Rail

PGE Electrical Transmission

Corridor

Driveway

Maintenance Road

Gas Line

Pipe Rack

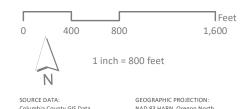
Zoning

RIPD Resource Industrial-

Planned Development

PA-80 Primary Agriculture

PF-80 Primary Forest



NAD 83 HARN, Oregon North Lambert Conformal Conic

Date: 2/24/2023 Map Created By: BJV



RiverEast Center, 1515 SE Water Avenue, #100, Portland, OR 97214

© 2014 MACKENZIE ALL RIGHTS RESERVED